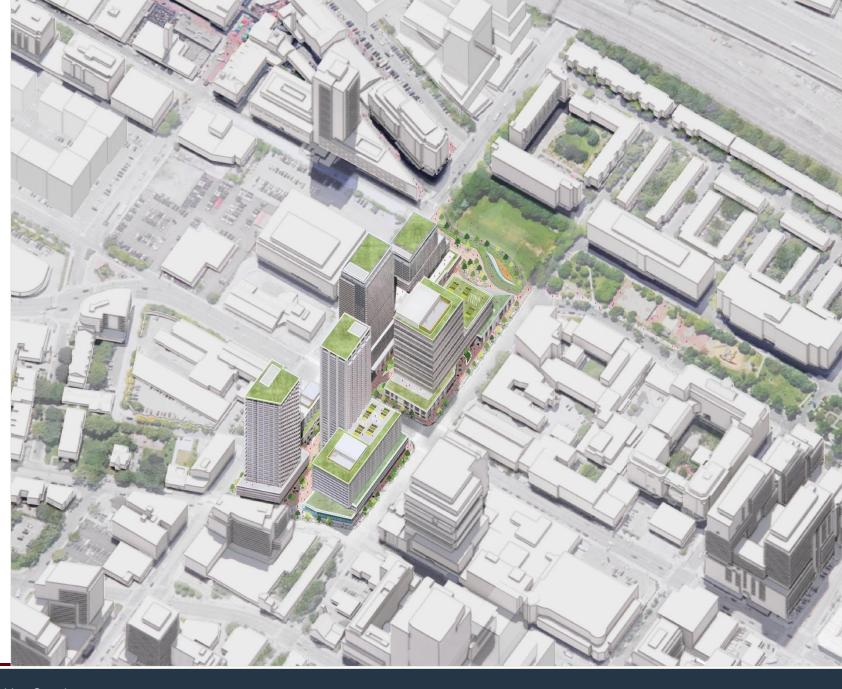
CORKTOWN

Open House #1 September 27, 2021







Land Acknowledgement

- We will begin this session by acknowledging that I am connecting from Toronto, which is the sacred gathering place for many Indigenous Peoples of Turtle Island.
- Today we are participating in this meeting from many different locations and we would like to take this moment to show respect to the long history and the many contributions of First Nations and the Métis in Ontario. For those who are participating that are not in Toronto, we encourage you to reflect on and acknowledge the Indigenous territory and unique history where you are located.
- Long before today, the land I am on has been home to many different Indigenous groups since time immemorial and forms part of the Dish with One Spoon Wampum between the Haudenosaunee (Hoe-den-oh-'show-nee) and the Anishinaabeg (Ah-nish-nah-beg), a treaty between the Indigenous people before settlers arrived here.
- This territory is covered by the Upper Canada Treaties and Toronto is specifically recognized as the traditional territory of the Mississaugas of the Credit First Nation.
- We recognize and deeply appreciate Indigenous peoples' historic connection to these lands and Ontario values its relationship with Indigenous peoples and communities.

Why Are We Here Tonight?

- Present our Transit-Oriented Communities ("TOC") program, timeline & objectives.
- Present the development concept for Corktown.
- Gather input on the development concept.
- Use tonight's discussion to inform our next Virtual Open House.

Agenda

- Introduction & Webinar Controls
- Opening Remarks
- Presentation
- Questions & Answers

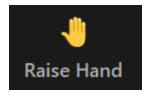
Rules of Engagement

- When asking a question either verbally or written, we ask that you be respectful of both panelists and fellow participants.
- Be considerate of other participants' time.
- It is important that we be respectful and tolerant of each other.

Zoom Webinar Controls — Main Controls



The Chat button has been deactivated. Use the Raise Hand or Q&A button instead to ask a question or make a comment.



Click or tap the Raise Hand button to enter the queue to ask a question or make a comment out loud. The button will be shaded yellow while your hand is raised, and you are in the queue.



Click or tap the Q&A button to open the Q&A window and submit a written question or comment.

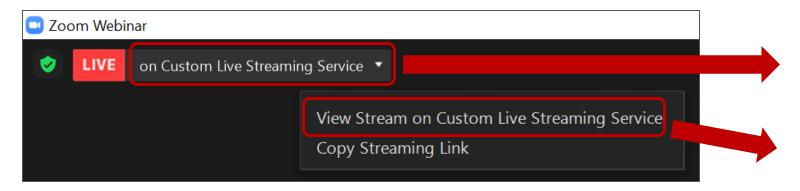


When using the phone:

- *6 Unmute/Mute
- *9 Raise/Lower Hand

Zoom Webinar Controls – Live Captions

Live automated captioning from Otter is available for participants joining through the Zoom app on their computer.



Step 1: In the upper left-hand corner of your Zoom window, click "on Custom Live Streaming Service".

Step 2: In the dropdown menu that appears, click "View Stream on Custom Live Streaming Service"

Step 3: Your default web browser will open to the live transcript on Otter.

Step 4: Click the "X" in the upper right-hand corner of the smaller overlay window to reveal the live transcript of the Open House.

Step 5: You are now viewing the live captions. The transcript will scroll for you automatically and label who is speaking.

Opening Remarks

Opening Remarks



Associate Minister of Transportation

Minister Stan Cho

Opening Remarks



Ward Councillor

Councillor Kristyn Wong-Tam

TOC Program, Timeline & Objectives

What is the Transit-Oriented Communities Program?

- The Province announced the TOC initiative in July 2020.
- The focus of the TOC program is to create vibrant communities at transit stations along priority transit lines (including the Ontario Line).
- Corktown was identified by the Province as one of the first TOCs.
- The Corktown TOC will create a mixed-use transit-oriented community, with new commercial and residential buildings oriented around the Transit Station.

The Provincial Objectives for the TOC Program

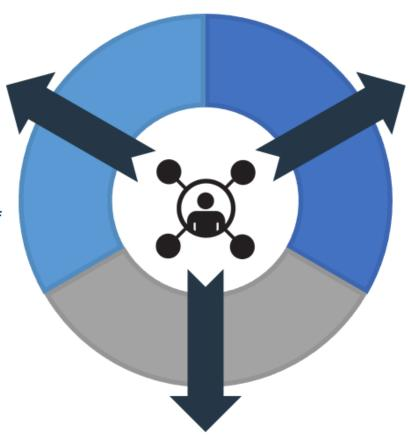


- Increasing transit ridership and reducing traffic congestion.
- Increasing housing supply (including affordable housing) and jobs.
- Catalyzing complete communities based on good planning principles.
- Offsetting the cost of station construction which would save taxpayers' money.
- Stimulating the economy through major projects for years after COVID-19.

Engaging with Local Partners

City of Toronto

IO has shared a suite of planning materials in March related to Corktown development and has been meeting regularly with its staff since to gather feedback.



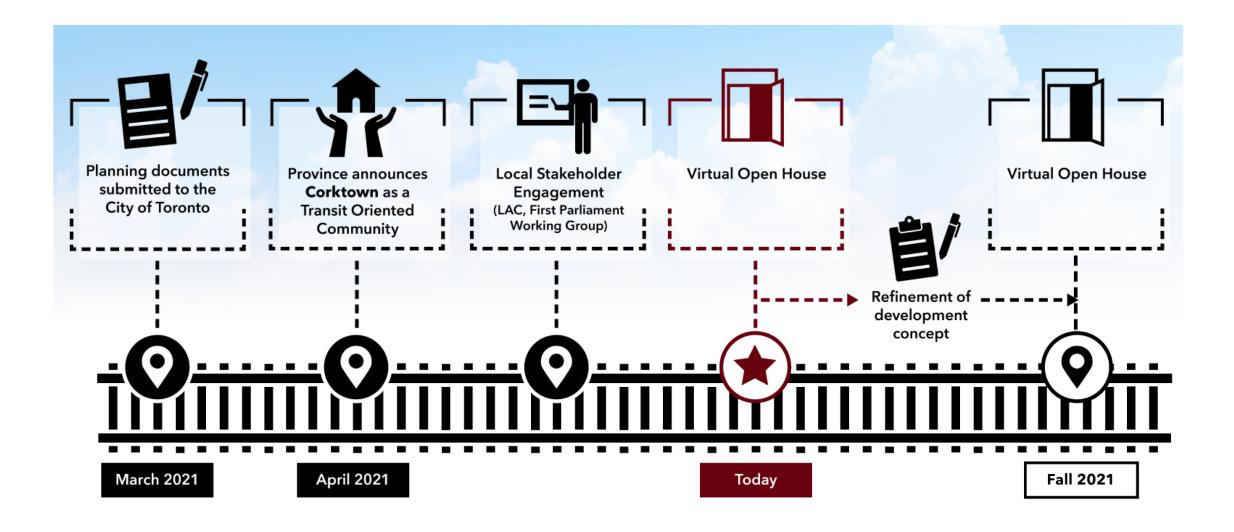
First Parliament Working Group

IO has participated in several meetings with Councillor Wong-Tam, partners, and community members; and presented the vision and ambitions of the Province for the Corktown sites.

Local Advisory Committee

IO has started engaging with 9 community/stakeholder representatives to receive early feedback of the priorities for the community.

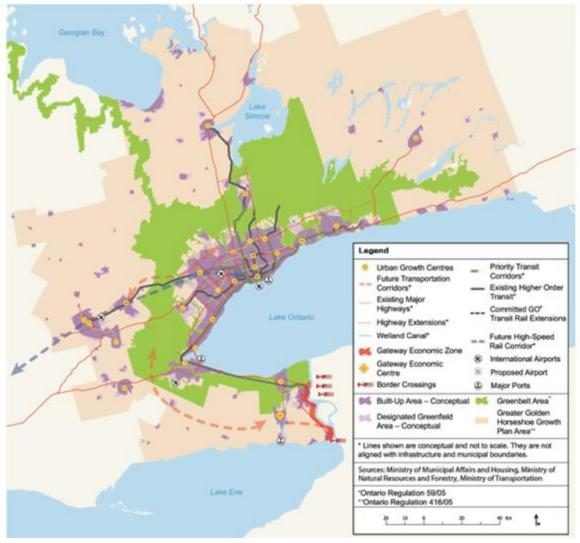
What is the Timeline for Corktown?



TOC Concept — Site Context

Provincial Planning Context

Growth Plan for the Greater Golden Horseshoe (2019)

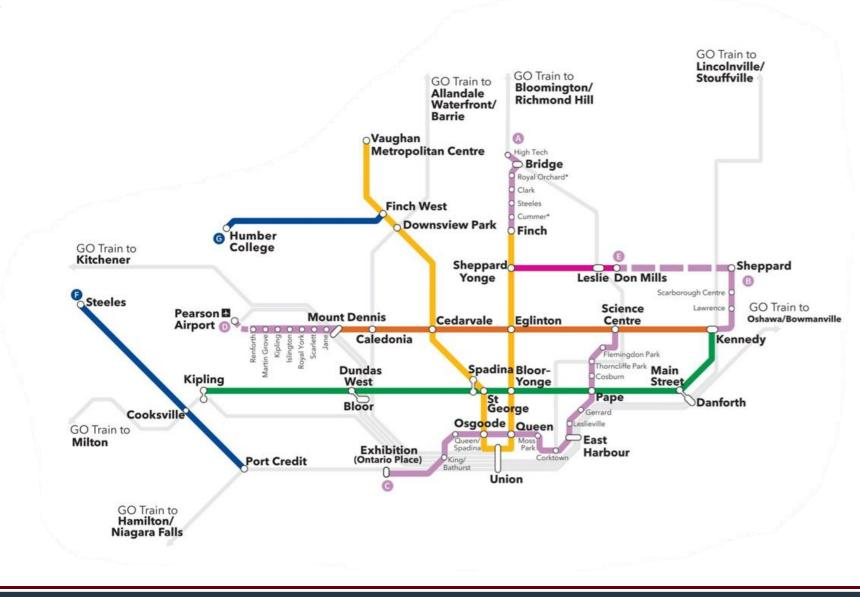




Regional Context

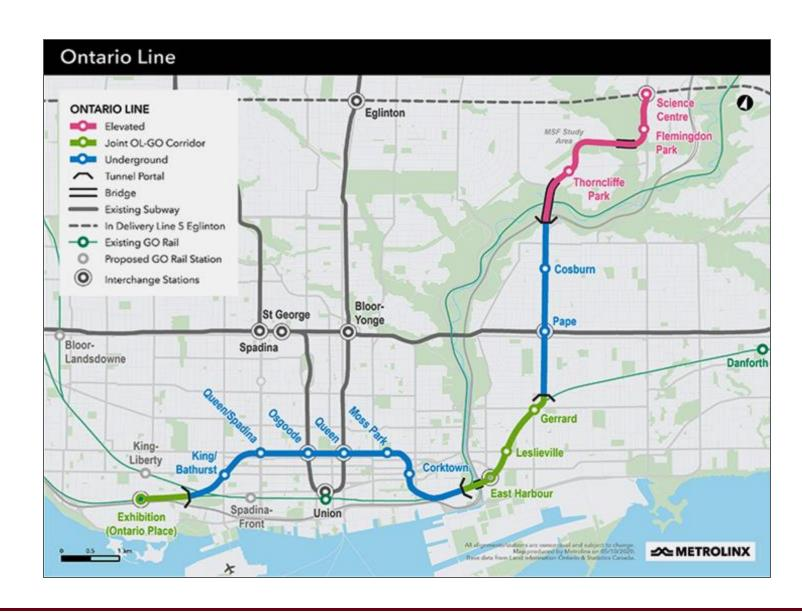
Subways Program





City Context

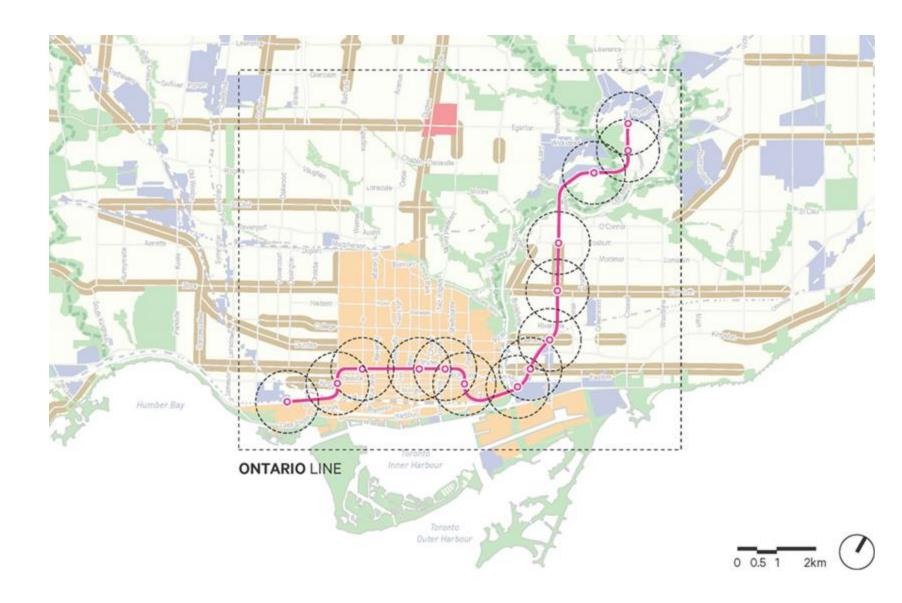
Ontario Line (Alignment)



City Context

Ontario Line (Urban Structure)



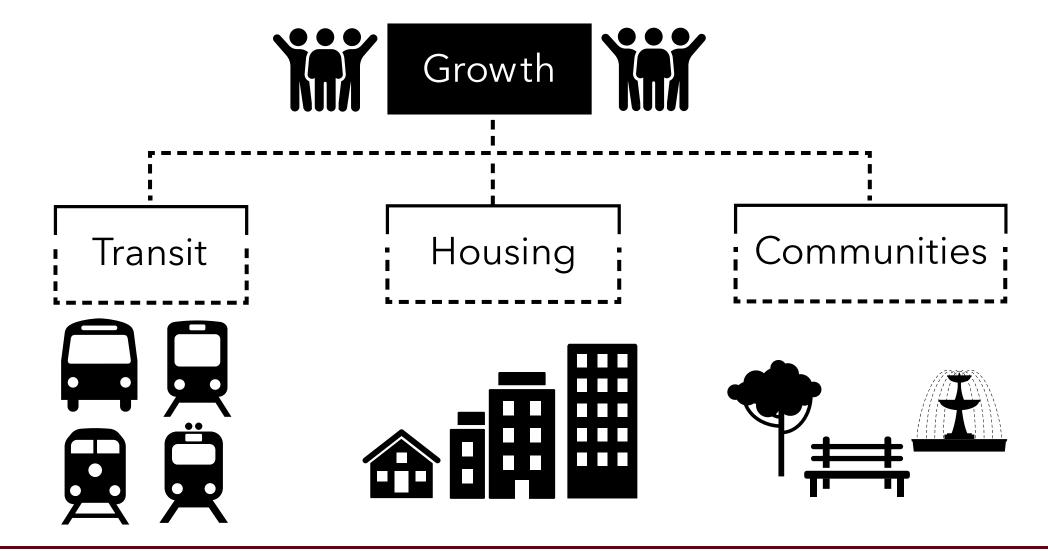


City Context

Ontario Line (Spatial Conditions) Tennodon Park Exhibition Elevated Stations ada IHul Topography (m) Underground **Stations** Distance between stations (km) 2.0 0.8 0.8 0.65 0.9 1.85 0.5 0.9 1.2 2.5 1.1 0.75 Underground

----- Above ground

Transit Oriented Communities (TOC)



TOC Planning Principles

Encourage transit supportive densities

Protect natural, built and cultural heritage

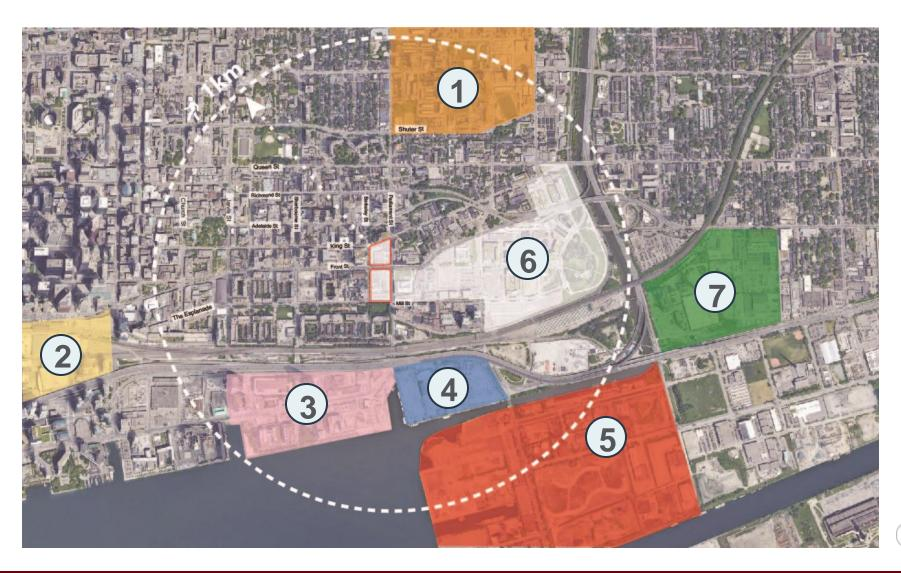
- Promote transit integration
- Provide an appropriate mix of uses

- Foster a great public realm
- Increase housing options and jobs in proximity to transit

Establish **appropriate fit** with station area

Enhance community amenities and infrastructure

Surrounding Context: Areas of Major Change



- 1 Regent Park Revitalization
- 2 South Core
- 3 East Bayfront
- 4 Quayside
- 5 Portlands
- 6 West Don Lands
- 7 Unilever Precinct (East Harbour)
- Subject Site:
 Corktown TOC



Local Context: King-Parliament Station Neighbourhood

A broad district that includes a number of the City's oldest streets, evolving into a distinct and vibrant mixed-use area, on the east side of Toronto's downtown core.



Jarvis-Parliament, Parliament Street



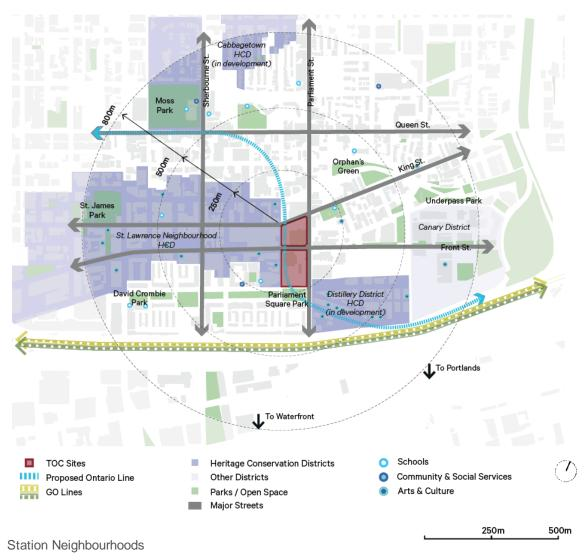
Corktown, Sackville Street



West Don Lands, Bayview Avenue



Distillery District



Local Context: Active Development Applications

Significant level of development occurring within the King-Parliament area, featuring primarily new residential condominium development with some office development.



158 Front Street East



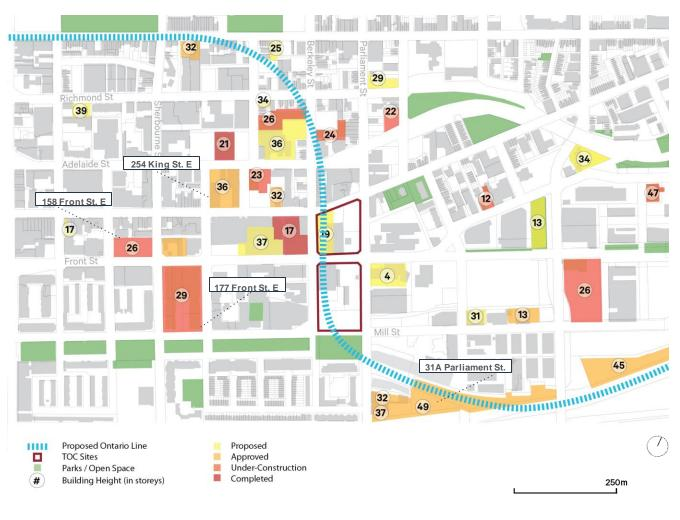
177 Front Street East



254 King Street East



31A Parliament Street



Development Context

Local Context: Integrated Transportation Network

The two TOC sites benefit from excellent access to existing surface transit and an active transportation network.



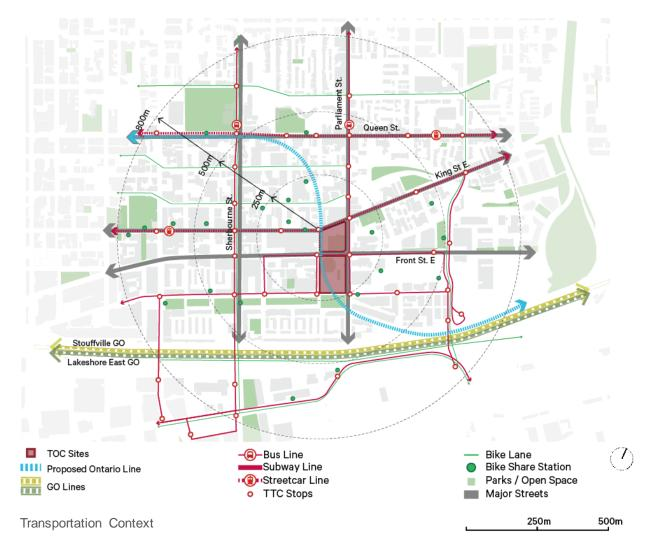
504 TTC Streetcar along King Street



Adelaide Street bike lane



Bike Share docks



Local Context: Public Realm & Open Space Network

The two TOC sites are located within a built-up urban neighbourhood with well-developed pedestrian infrastructure and a mature network of parks and open spaces.



Parliament Square Park



Berkeley Street looking south




David Crombie Park



Public Realm Context

Site Context

Existing Condition



King-Parliament neighbourhood with TOC sites in foreground, looking northwest Image Source: Urban Toronto

Site Context

North Site ("King Site")

383 King St E, 39 Berkeley, 250-260 Front St E, 68-70 Parliament St

Site Area: 8,643 sq.m. Current Use: Commercial



South Site ("Front Site")

265-271 Front St E; 3-25 Berkeley St

Site Area: 12,472 sq.m. Current Use: Commercial






Planning Policy Context


TOC plans respond to a range of provincial, municipal and local policy objectives.

Provincial

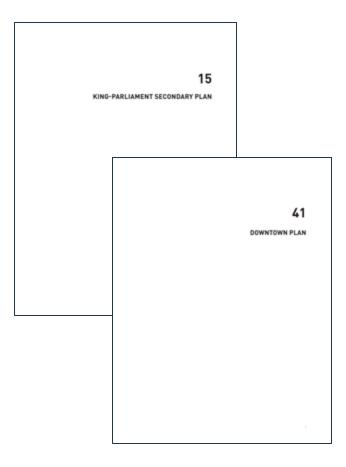


City of Toronto





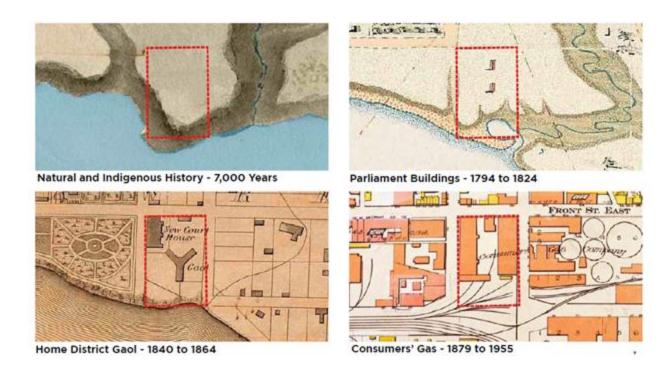
Local Area




First Parliament Heritage Interpretation Strategy (2018)

"The protection of the archaeological resource and interpretation of the site's history will help direct the planning and organization of the site."

(City of Toronto First Parliament Master Plan Presentation)



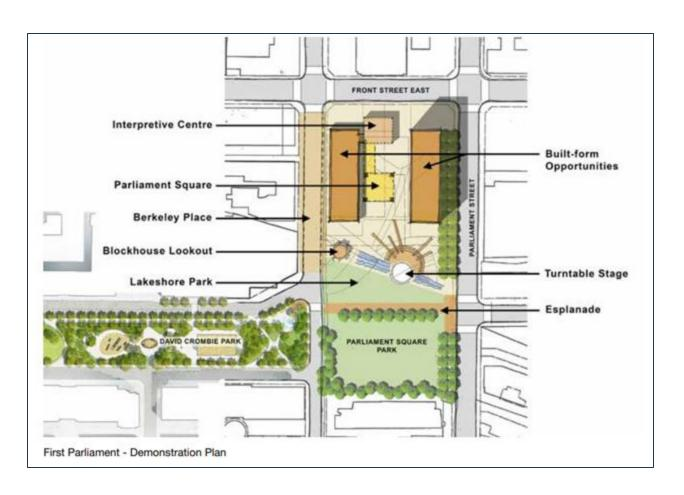
Source: First Parliament Heritage Interpretation Strategy and Master Plan Long Range Master Plan



First Parliament Heritage Interpretation Strategy and Master Plan (2018-2021)


"First Principles" for First Parliament:

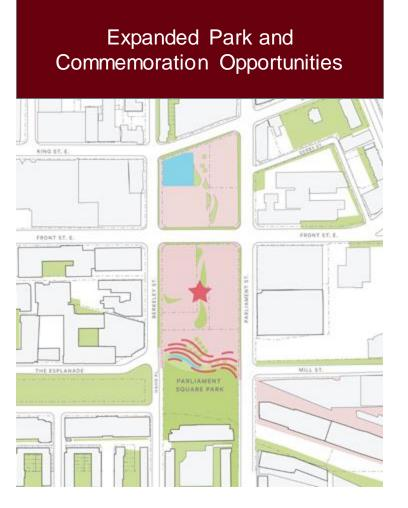
- 1. Conserve the site's cultural heritage value and resources.
- 2. Optimize the value of the site as an important public asset.
- 3. Reveal the site's history through every planning move.
- 4. Plan the site as a single entity for the long term.
- 5. Make the site safe and comfortable for all users.
- 6. Develop a design character that is sympathetic to the site's heritage, but complementary of its time.
- Collaborate with municipal and provincial stakeholders, and with Indigenous Nations and the general public.

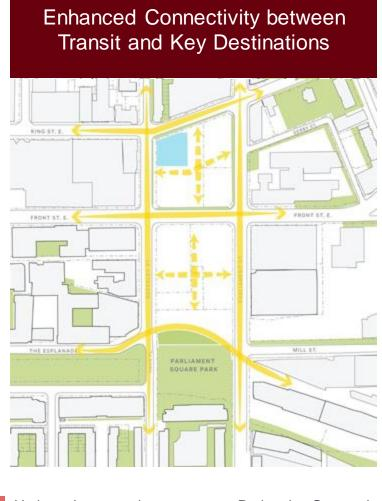


TOC Design Concept

Structuring Elements









OL Alignment

Corktown Station

Heritage Interpretation

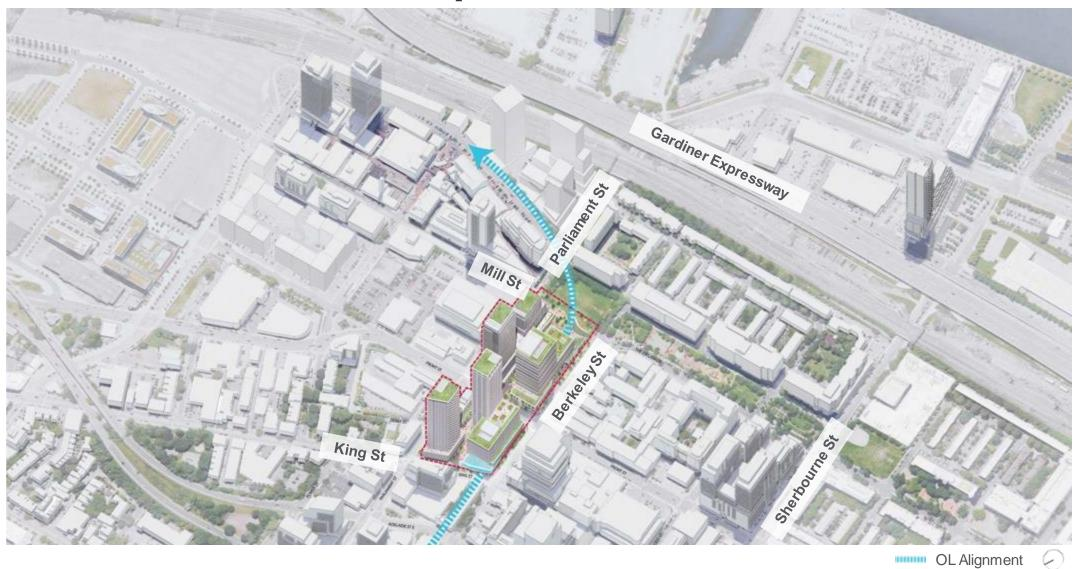
Pedestrian Connection

Programming Anchors



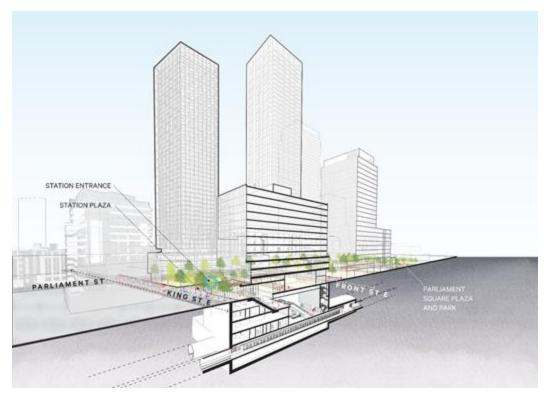


Corktown TOC Concept



Station Location and Integration

The development on the north site is structurally integrated with the planned subway station, with station access provided off both the King Street and Berkeley Street frontages.



Cross-section showing below-grade Station infrastructure, with the north site in foreground.



Illustrative render showing view of Station from King St. E. and Berkeley St.

Key Public Realm Features

The site organization considers and reinforces established street and block patterns, and is guided by a landscape and public realm strategy which maximizes connectivity to surrounding streets, open spaces, and neighbourhood destinations.



 $Illustrative\ render\ showing\ view\ looking\ northeast\ from\ Berkeley\ St.\ and\ The\ Esplanade.$



- A Library building plaza
 - District Branch Library green roof
- Proposed bicycle lane that connects to Queen Street
- Connect site with historic location of First Parliament building
- Retail frontage to enhance Priority Streets
 - Streetscape with trees and planters with a raised curb
 - Mid-block connection to Parliament Square Park, the Esplanade and David Crombie Park

Active Transportation Network

Building entrance

Servicing and loading

- Extent of tower above

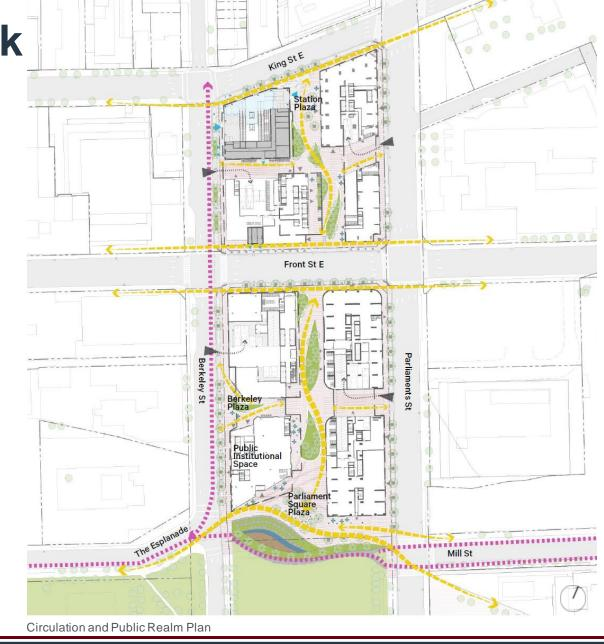
Property line

Proposed tree

Existing tree

Planter and grass

Mid-block connections prioritize pedestrian circulation and connectivity to transit, while the expanded bike network features a new connection between The Esplanade and Mill Street and accommodation for a proposed bike lane along Berkeley Street.




Existing bus shelter

Proposed bike ring

Proposed bench

--- Table and chairs

Poll Question



There will be a discussion covering the following topics this evening. Which three would you most like to comment on?

- 1. Parks and open space
- 2. Site history and commemoration
- 3. Streetscape design
- 4. Built Form
- 5. Land use mix
- 6. Institutional space
- 7. Other

North Site: Public Realm and Open Space

The North Site will deliver transit-oriented and pedestrian-friendly streetscape improvements along King St. East, Front St. East, and Parliament St., while enhancing pedestrian and cycling movements along Berkeley St.



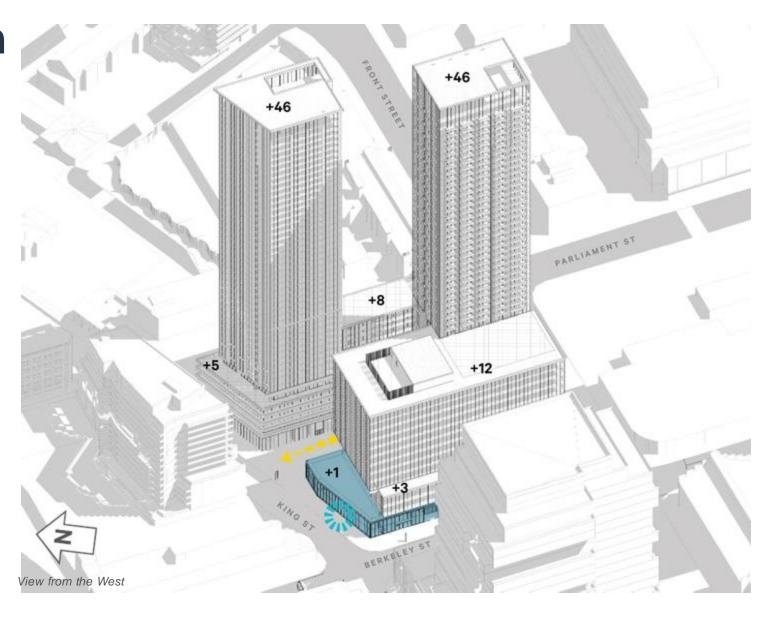
Illustrative render showing station headhouse and entrance from mid-block connection along King St. E.



North Site: Built Form

North Site	
Maximum Height (incl. mechanical)	46 ST/164.1m
Density (FSI)*	11.0
Total GFA (sq. m)	93,992
Residential GFA	65,258
Non-Residential GFA	28,734
Residential Units	840
Larger Sized Units	348
Vehicular Parking	271
Bicycle Parking	1135

Stats based on indicative concept

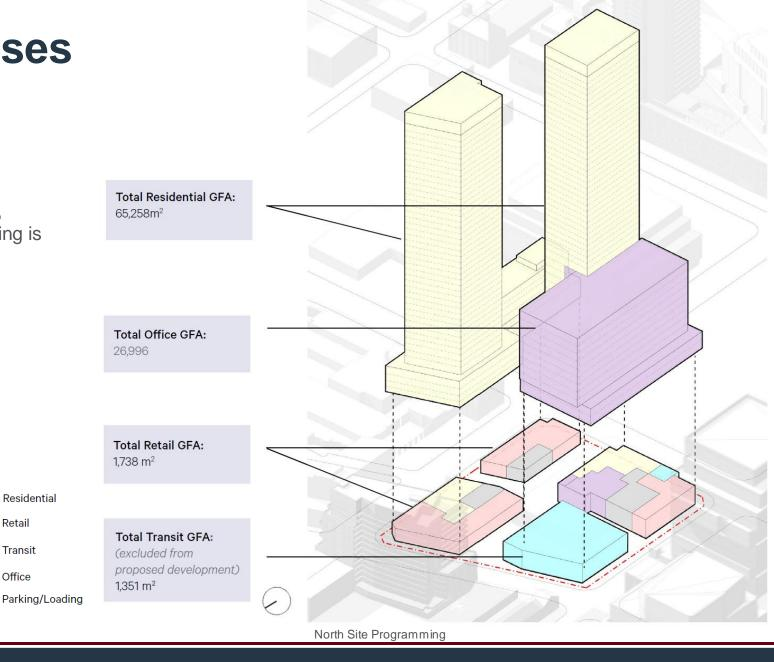


^{*}inclusive of transit station (provided through separate process)

North Site: Mix of Uses

The proposed mix of uses will support the establishment of a complete community within the Corktown neighbourhood.

The West Building is comprised of transit, retail, residential and office uses, while the East Building is made up of largely residential uses, with the exception of retail on the ground floor.



Residential

Retail

Transit

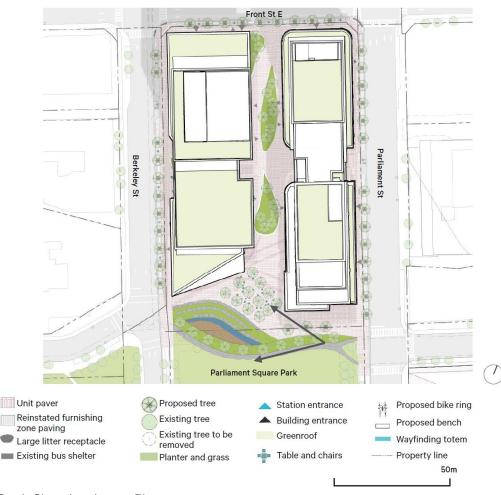
Office

South Site: Public Realm and Open Space

The proposed strategy for the South Site extends the area's existing green space network and introduces several new outdoor public spaces that celebrate the rich archaeological history of the First Parliament site.



Illustrative render showing 'First Parliament Plaza' and public institutional use adjacent to outdoor public amenities

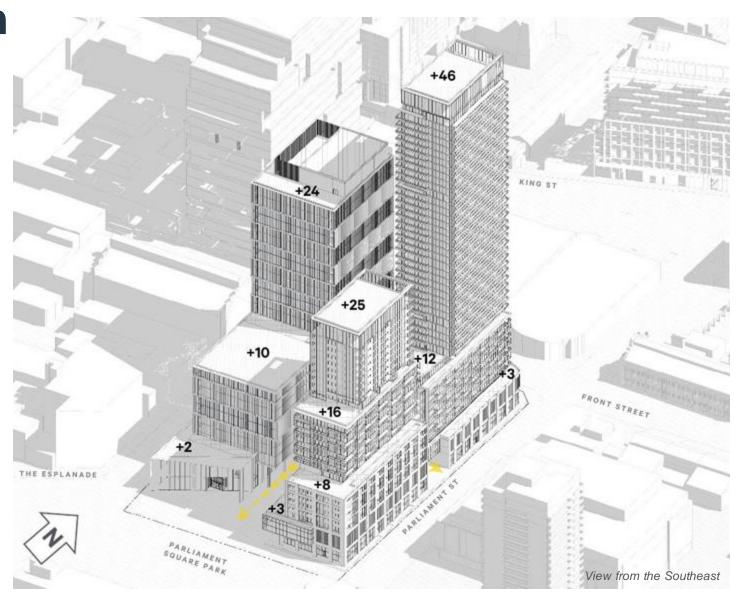


South Site - Landscape Plan

South Site: Built Form

South Site	
Maximum Height (incl. mechanical)	46 ST/152.0m
Density (FSI)*	8.6
Total GFA (sq. m)	107,218
Residential GFA	60,129 [†]
Non-Residential GFA	47,089
Residential Units	740
Larger Sized Units	284
Vehicular Parking	297
Bicycle Parking	941

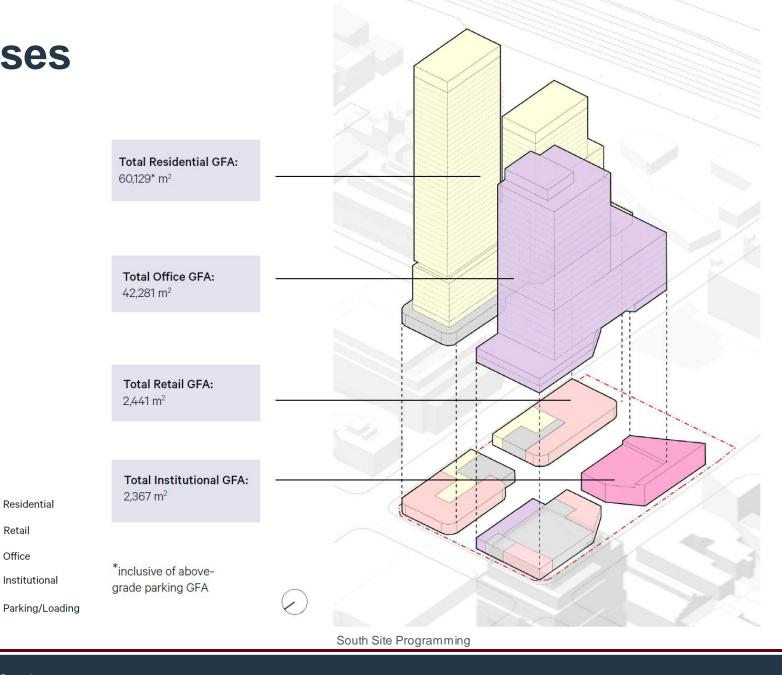
Stats based on indicative concept †inclusive of above-grade parking GFA



South Site: Mix of Uses

The proposed TOC introduces a diverse range of uses that will provide housing and employment opportunities while enhancing the liveability of the Corktown neighbourhood.

The West Building is comprised of nonresidential uses including office, institutional and retail, while the East Building is made up of largely residential uses, with retail at-grade.

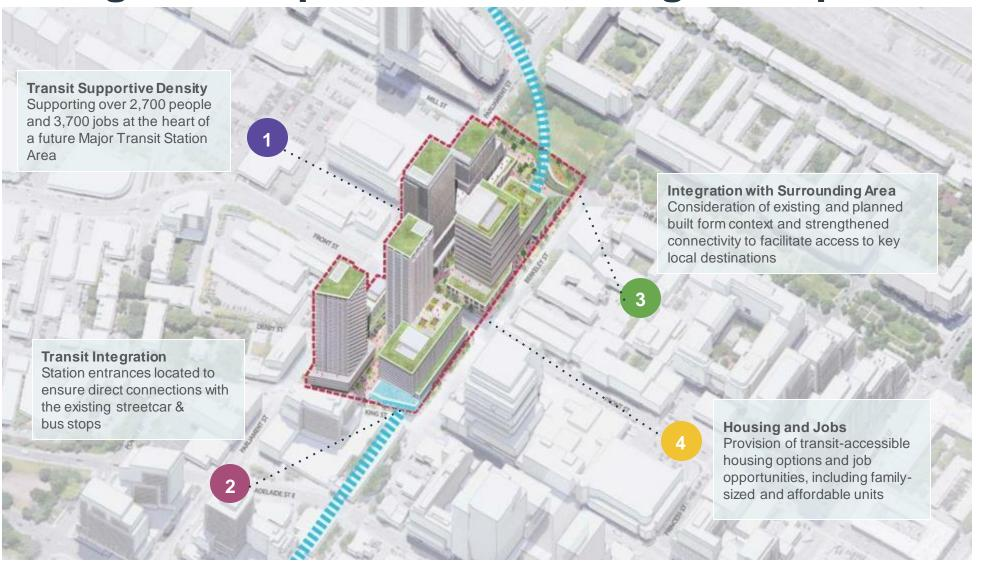


Residential

Institutional

Retail Office

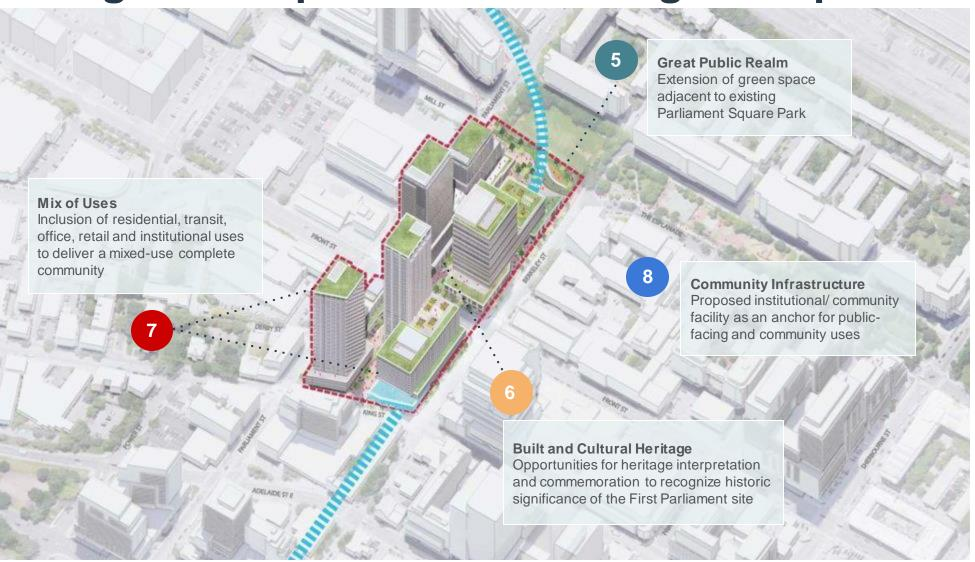
Design Concept — TOC Planning Principles



- 1 Encourage transit supportive densities
- Promote transit integration
- 3 Establish appropriate fit with station area
- Increase housing options and jobs in proximity to transit



Design Concept — TOC Planning Principles



- Foster a great public realm
- Protect natural, built and cultural heritage
- Provide an appropriate mix of uses
- Enhance community amenities and infrastructure




Questions & Answers

Zoom Webinar Controls — Main Controls



The Chat button has been deactivated. Use the Raise Hand or Q&A button instead to ask a question or make a comment.



Click or tap the Raise Hand button to enter the queue to ask a question or make a comment out loud. The button will be shaded yellow while your hand is raised, and you are in the queue.




Click or tap the Q&A button to open the Q&A window and submit a written question or comment.



When using the phone:


- *6 Unmute/Mute
- *9 Raise/Lower Hand



Tonight's Q&A



EngageIO.ca/en/Corktown



Future Open Houses

What are the Next Steps?

Open House#2
Fall 2021

Transit Station
Construction
Commences 2022

TOC Construction *Commences* ~2029

For More Information/Input, Please Visit Our Website:

EngageIO.ca/en/Corktown

